

Sample Site, Sample Street, Anytown, UK

# **Professional opinion**



There is an identified mining risk and further action is recommended. See guidance on <a href="mage2">page 2</a> >.

# Site plan



#### **Search results**



#### **Non-coal mining**

**Further action** 

page 4 >



#### **Natural instability**

Not identified



### Coal mining (CON29M)

**Pass** 



#### Infilled land

Not identified



#### **Historical features**

**Identified** 

page 4 >



#### **Sinkholes**

Not identified



#### **Geological features**

Not identified



#### **Cheshire brine**

Not identified



#### Oil and gas

Not identified

Assesses mining risk from; **Stone**, **Clay**, **Metals**, **Evaporites** and **Hydrocarbons**Includes CON29M with mining entry interpretive assessment and Cheshire Salt Search as required



Conveyancing Information Executive

Contact us with any questions at: info@groundsure.com 

01273 257 755

✓

Ref: Sample\_Georisk+Res Your ref: Sample

**Grid ref**: 123456 123456 **Date**: 22 February 2024







To save you time when assessing the report, we only provide maps and data tables of features we have identified to be of note.

You can view a full list of the information we have searched on page 18 >.

# Non-coal mining assessment



We consider there to be a non-coal mining-related risk to the property. Please refer to the assessment of mining experts Groundsure below for further details.



### Non-coal mining

Mining types: Coal, Metals, Unspecified

#### Past mining activity

The property lies within a former metalliferous mining lease boundary.

The property is underlain by ironstone workings at a depth of approximately approximately 55 metres below surface. Mining Searches UK have not confirmed the precise depth, stability and extent of these workings. There is the possibility of ground movement associated with these workings within the property.

#### **Current and future mining**

According to our archive the property does not presently lie within an area with planning permission for noncoal mineral development. We are not aware of any planned future mining activity.

#### **Next steps for consideration:**

 Unless there is already a detailed survey available, a prudent purchaser may wish to consider obtaining a visual inspection looking for visible defects and signs of mining-related settlement or subsidence effects. This inspection should be carried out by a suitably qualified and experienced person, who could be sought through <u>www.ricsfirms.com</u> **7**.

Contact our geology department at geology@groundsure.com 

✓ or 01209 218861 to discuss options.







# Coal mining (CON29M) assessment

We consider the property to be acceptably free from coal mining related risk. No further action is required with regards to past coal mining.



## Coal mining

CON29M reports are a requirement for conveyancing and are recommended throughout the official Coal Mining Reporting Area. This is the area within which it is deemed prudent to clarify the risk presented by coal mining, using the questions laid out in the Law Society's CON29M form. The need for a CON29M does not always translate to an identification of risk, and reports will often be assessed as free from risk or 'Passed' even though they are within the official Coal Mining Reporting Area.

### Other considerations

No other ground hazards within the scope of this report have been identified at the site.

Grid ref: 123456 123456



# Non-coal mining summary





## Mining records

Records relating to recorded mining areas or activity have been identified in the vicinity of the site.

See <u>page 7</u> > for details. The Non-coal mining assessment on <u>page 2</u> > will cover any next steps relating to these features, if applicable.

Mining features Identified
Mine plans Identified
Researched mining Not identified
BritPits Not identified
Mineral Planning Areas Not identified

Non-coal mining areas
Mining cavities
Coal mining areas
Brine areas

Brine areas
Gypsum areas
Tin mining areas

Not identified
Identified
Identified
Not identified
Not identified
Not identified



# **Historical features**

Historical mapping has identified mining features in the vicinity of the site.

See <u>page 11</u> > for details. The Non-coal mining assessment on <u>page 2</u> > will cover any next steps relating to these features, if applicable.

Non-coal mining
Coal and associated mining
Industry associated with
mining

Identified
Identified
Not identified



# **Geological features**

No geological features indicative of mining activity or other sources of ground instability have been identified in the vicinity of the site. Artificial and made ground Mineral veins

Not identified Not identified



# Oil and gas

No historical, active or planned wells or extraction areas have been identified near the property.

Oil and gas areas
Oil and gas wells

Not identified Not identified





# Coal mining (CON29M) summary





## Coal mining (CON29M) summary

No features of concern have been identified relating to past, present or future coal mining. The risk posed by coal mining has been assessed using official Coal Authority data and in accordance with The Law Society CON29M (2018) Guidance Notes. Additional interpretation of mine entries has also been carried out where necessary.

See page 13 > for further details

1. Past underground	Not identified
2. Present underground	Not identified
3. Future underground	Not identified
4. Mine entries	Not identified
5. Coal mining geology	Not identified
6. Past opencast	Not identified
7. Present opencast	Not identified
8. Future opencast	Not identified
9. Subsidence claims	Not identified
10. Mine gas emissions	Not identified
11. Emergency Call Out	Not identified





# **Ground stability summary**





## **Natural instability**

Searches of natural ground stability data have not identified any potential ground stability risks.

Shrink-swell hazard
Natural ground subsidence
Landslides
Natural cavities

Non-Plastic
Not identified
Not identified
Not identified
Not identified



## **Infilled land**

No recorded areas of infilled land or landfill have been identified in the vicinity of the site.

Infilled land
Historical landfill sites

**Coastal erosion** 

Not identified Not identified



## **Sinkholes**

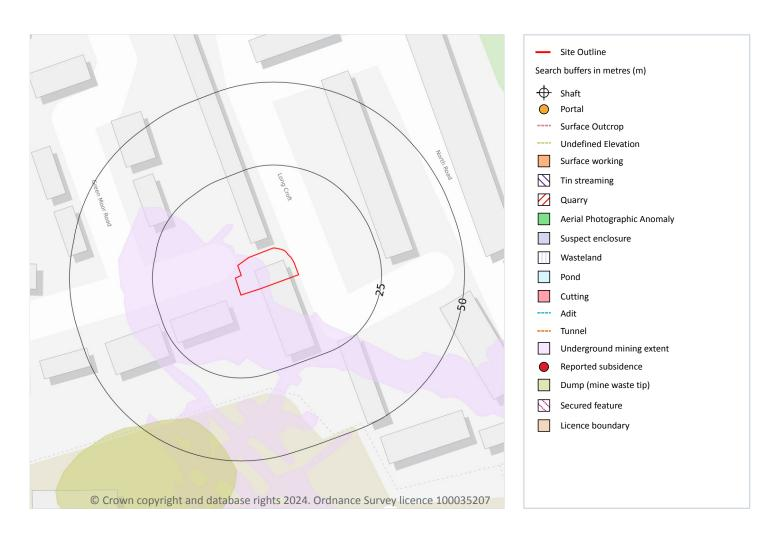
No records of sinkholes have been identified in the vicinity of the property.

Reported recent incidents Recorded incidents (BGS) Recorded incidents (Stantec) Historical incidents Not identified Not identified Not identified Not identified



# Non-coal mining / Mining features





### **Underground mine workings**

Underground mine workings presenting a potential risk, including adits and seam workings, identified from BGS Geological mapping and mine plans sourced from the BGS and various collections and sources.

Location	Feature	Mineral	Mining type
On site	Underground mining extent	-	Unspecified
This data	a is sourced from Groundsure		

#### Mine waste tips

Mine waste tips identified from OS, BGS Geological mapping, Lidar data, and mine plans sourced from the BGS and various collections and sources.







# Sample Site, Sample Street, Anytown, UK

# GeoRisk +

Location	Feature	Mineral	Mining type
40m SW	Mine waste tip	Copper	Metals

#### This data is sourced from Groundsure

#### **Mining Record Office plans**

The property has been found to be either within or in proximity to areas defined on Mining Record Office plans. This dataset is representative of Mining Record Office plan extents held by Groundsure and should be considered approximate. Where possible, plans have been located and any specific areas of risk they depict have been captured. Any such risk areas or features in the vicinity of the property are presented on the 'Mining features' map and within the detailed sections on Mine entries, Mineralised veins, Surface workings, Surface features, Underground mine workings or Mine waste tips.

#### This data is sourced from Groundsure

#### **BGS** mine plans

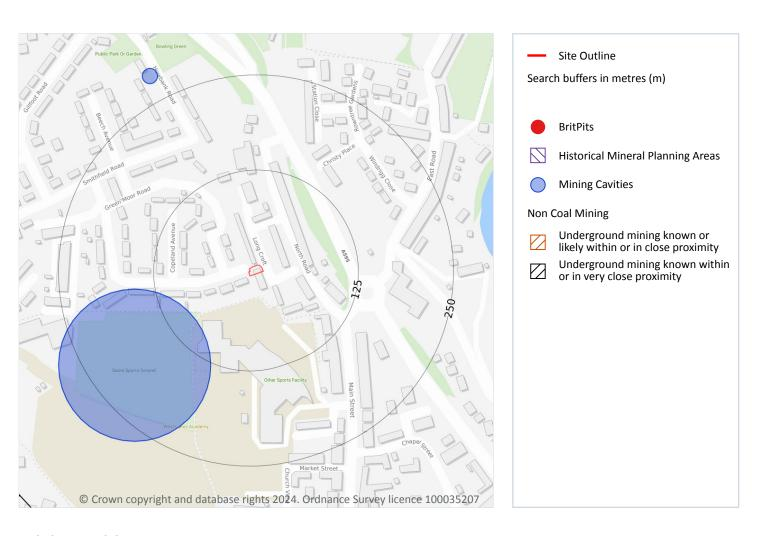
The property has been found to be either within or in proximity to areas defined on BGS mine plans. This dataset is representative of BGS mine plan extents held by Groundsure and should be considered approximate. Where possible, plans have been located and any specific areas of risk depicted have been captured. Any such risk areas or features in the vicinity of the property are presented on the Mining features map and within detailed sections on Mine entries, Mineralised veins, Surface workings, Surface features, Underground mine workings or Mine waste tips.

This data is sourced from Groundsure.



# Non-coal mining / Mining records





### Mining cavities

Industry recognised national database of mining cavities. Degraded mines may result in hazardous subsidence (crown holes). Climatic conditions and water escape can also trigger subsidence over mine entrances and workings.

Location	Mine Address	Mineral	Data source	Publisher
92m SW	Helder, Cumbria	Hematite	LISTING OF NEW MINERAL RECORDS OFFICE CATALOGUE.	UNPUBLISHED/DRAFT

This data is sourced from Stantec UK Ltd.



Ref: Sample\_Georisk+Res Your ref: Sample

Grid ref: 123456 123456





Sample Site, Sample Street, Anytown, UK

# GeoRisk +

### **Coal mining areas**

The property is within a generalised area that could be affected by past, current or future coal mining.


This data is sourced from the Coal Authority.



# Non-coal mining / Historical features







### **Non-coal mining**

Historical land uses identified from Ordnance Survey mapping that involved mining for substances other then coal.

Location	Land use	Date
On site	Iron Ore Mine	1899
On site	Unspecified Mine Quarry	1898
27m S	Unspecified Pit	1899
36m SW	Unspecified Heap	1926
36m SW	Unspecified Pit	1898
40m SW	Unspecified Heap	1948

Grid ref: 123456 123456





Location	Land use	Date
40m W	Unspecified Pit	1898
45m W	Unspecified Pit	1899
133m E	Ground Workings	1961
133m E	Ground Workings	1969
171m NW	Unspecified Disused Pit	1926
171m NW	Unspecified Pit	1898
174m E	Unspecified Mine	1898
179m E	Ground Workings	1969
237m NW	Iron Ore Mine	1899
237m NW	Mine	1924

This data is sourced from Groundsure.

### Coal and associated mining

Historical land uses identified from Ordnance Survey mapping that indicate the presence of coal working. Coal mines were often also associated with the extraction of ironstone.

Location	Land use	Date
153m W	Old Coal Shaft	1926
156m W	Old Coal Shaft	1924

Contact us with any questions at:

01273 257 755

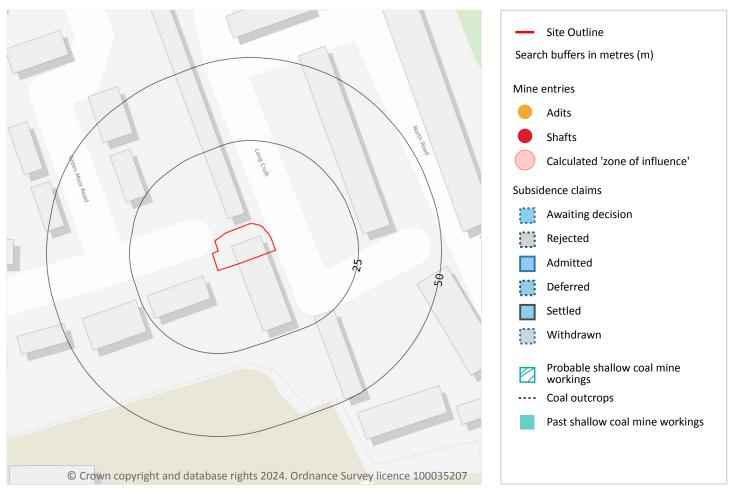
This data is sourced from Groundsure.





# Coal mining (CON29M)





### Coal mining (CON29M)

The map above shows relevant, mappable hazards identified that could constitute a risk to the property. It does not necessarily show all features or potential issues identified in this report. Further details of any features shown indicating the location of Mine Entries or Subsidence Claims can be found in the relevant sections of this report (4 and 9 respectively).

Responses to the Law Society CON29M Coal Mining search enquiries are produced using official Coal Authority data and the expert interpretation of Groundsure. This report is prepared in accordance with The Law Society CON29M (2018) Guidance Notes. Additional interpretation and calculation of mine entry zones of influence has also been carried out by Groundsure using Coal Authority and British Geological Survey data.

Please read this report carefully, and in particular any sections flagged with an amber 'i'.



**Grid ref**: 123456 123456





These enquiries are The Law Society CON29M (2018) Coal Mining search enquiries and are used with permission of The Law Society. The Law Society CON29M Coal Mining search enquiries are protected by copyright owned by The Law Society of 113 Chancery Lane, London WC2A 1PL. The Law Society has no responsibility for information provided in response to CON29M (2018) Coal Mining search enquiries within this report or otherwise.

# 1. Past underground coal mining



Is the property within the zone of likely physical influence on the surface of past underground coal workings?

 The property does not lie within the potential zone of influence of any recorded underground coal workings.

# 2. Present underground coal mining



Is the property within the zone of likely physical influence on the surface of present underground coal workings?

 The property does not lie within the boundary of an underground site from which coal is being removed by underground methods.

# 3. Future underground coal mining



(a) Is the property within any geographical area for which the Coal Authority is determining whether to grant a licence to remove coal by underground methods?

• The property does not lie within the boundary of an underground site for which the Coal Authority is determining whether to grant a licence to remove coal by underground methods.

(b) Is the property within any geographical area for which a licence to remove coal by underground methods has been granted?

• The property does not lie within the boundary of an underground site for which a licence to remove coal by underground methods has been granted.

(c) Is the property within the zone of likely physical influence on the surface of planned future underground coal workings?

• The property does not lie within the zone of likely physical influence on the surface of planned future underground workings.

(d) Has any notice of proposals relating to underground coal mining operations been given under section 46 of





the Coal Mining Subsidence Act 1991?

 No notices have been given under Section 46 of the Coal Mining Subsidence Act 1991 stating that the land is at risk of subsidence.

#### 4. Mine entries



Are there any shafts and adits or other entries to underground coal mine workings within the property or within 20 metres of the boundary of the property?

No coal mine entries are recorded to lie within 20 metres of the property.

# 5. Coal mining geology



Is there any record of any fault or other line of weakness due to coal mining at the surface within the boundary of the property that has made the property unstable?

 No damage arising from geological faults or other lines of weakness activated by coal mining are recorded within the property.

## 6. Past opencast coal mining



Is the property situated within the geographical boundary of an opencast site from which coal has been removed in the past by opencast methods?

 The property does not lie within the boundary of an opencast site from which coal was removed by opencast methods.

# 7. Present opencast coal mining



Is the property within 200 metres of the boundary of an opencast site from which coal is being removed by opencast methods?

 The property does not lie within 200 metres of the boundary of an opencast site from which coal is being removed by opencast methods.

# 8. Future opencast coal mining



(a) Is the property within 800 metres of the boundary of an opencast site for which the Coal Authority are determining whether to grant a licence to remove coal by opencast methods?





The property does not lie within 800 metres of the boundary of an opencast site for which the Coal
 Authority are determining whether to grant a licence to remove coal by opencast methods.

(b) Is the property within 800 metres of the boundary of an opencast site for which a licence to remove coal by opencast methods has been granted?

• The property does not lie within 800 metres of the boundary of an opencast site for which a licence to remove coal by opencast methods has been granted.

## 9. Coal mining subsidence claims



(a) Has any damage notice or claim for alleged coal mining subsidence damage to the property been given, made or pursued since 31st October 1994?

 We have no evidence of a damage notice or subsidence claim for the property or within 50m of the property since 31st October 1994.

(b) In respect of any such notice or claim has the responsible person given notice agreeing that there is a remedial obligation or otherwise accepted that a claim would lie against them?

- Not applicable.
- (c) In respect of any such notice or acceptance has the remedial obligation or claim been discharged?
- Not applicable.
- (d) Does any current "Stop Notice" delaying the start of remedial works or repairs affect the property?
- There are no current Stop Notices delaying the start of remedial works or repairs to the property.
- (e) Has any request been made under Section 33 of the 1991 Act to execute preventive works before coal is worked, which would prevent the occurrence or reduce the extent of subsidence damage to any buildings, structures or works and, if yes, has any person withheld consent or failed to comply with any such request to execute preventive works?
- There is no record of a request that has been made to carry out preventive works before coal is worked under Section 33 of the Coal Mining Subsidence Act 1991.

NB. Records of damage notices or subsidence claims before 31st October 1994 are excluded from The Coal Authority data from which this search is compiled.

# 10. Mine gas emissions



Does the Coal Authority have record of any mine gas emission within the boundary of the property being reported that subsequently required action by the Authority to mitigate the effects of the mine gas emission?

No mine gas emissions are recorded within the boundary of the property.





# 11. Emergency Surface Hazard Call Out incidents



Have the Coal Authority carried out any work on or within the boundaries of the property following a report of an alleged hazard related to coal mining under the Authority's Emergency Surface Hazard Call Out procedures?

No Emergency Surface Hazard Call Out procedures are recorded against the property.



#### **Datasets searched**

This is a full list of the data searched in this report. If we have found results of note we will state "Identified". If no results of note are found, we will state "Not identified". Our intelligent filtering will hide "Not identified" sections to speed up your workflow. Please note: if a GeoRisk + report, the CON29M and Cheshire Salt Search content is not covered in the below.

Mining features	
Mine entries	Not identified
Mineralised veins	Not identified
Surface workings	Not identified
Surface features	Not identified
Underground mine workings	Identified
Reported subsidence	Not identified
Mine waste tips	Identified
Secured features	Not identified
Licence boundaries	Not identified
Researched mining	Not identified
Mining Record Office plans	Identified
Mining Record Office plans  BGS mine plans	Identified Identified
BGS mine plans	
BGS mine plans Mining records	Identified
Mining records  BritPits	Identified  Not identified
Mining records  BritPits  Mineral Planning Areas	Not identified  Not identified
Mining records BritPits Mineral Planning Areas Non-coal mining areas	Not identified  Not identified  Not identified
BGS mine plans  Mining records  BritPits  Mineral Planning Areas  Non-coal mining areas  Mining cavities	Not identified  Not identified  Not identified  Identified
Mining records  BritPits  Mineral Planning Areas  Non-coal mining areas  Mining cavities  Coal mining areas	Not identified  Not identified  Not identified  Identified  Identified

Historical Features	
Non-coal mining	Identified
Coal and associated mining	Identified
Industry associated with mining	Not identified
Geological features	
Artificial and made ground (10k)	Not identified
Linear features - mineral veins (10k)	Not identified
Artificial and made ground (50k)	Not identified
Linear features - mineral veins (50k)	Not identified
Oil and gas	
Oil or gas drilling well	Not identified
Proposed oil or gas drilling well	Not identified
Licensed blocks	Not identified
Potential future exploration areas	Not identified
Natural instability	
Property shrink-swell assessment	Not identified
Shrink-swell clays	Not identified
Landslides	Not identified
National landslide database	Not identified
Running sands	Not identified
Compressible deposits	Not identified
Collapsible deposits	Not identified
Dissolution of soluble rocks	Not identified





Natural instability	
Natural cavities	Not identified
Coastal Erosion	
Complex cliffs	Not identified
Projections with intervention measures in place	Not identified
Projections with no active intervention	Not identified
Infilled land	
Infilling from historical mapping	Not identified
Active landfill sites	Not identified
Historical landfill (from Environment Agency records)	Not identified
Historical landfill (from Local Authority and historical mapping records)	Not identified
Sinkholes	
Reported recent incidents	Not identified
Recorded incidents (BGS)	Not identified
Recorded incidents (Stantec)	Not identified
Historical incidents	Not identified





## **Notes and guidance**

### **Summary of potential report outcomes**

#### **Action required**

There is an identified mining risk and further action is recommended.

- based on all available mining data further mining investigation is required
- the client should be informed of the recommended actions
- depending on the outcome of recommended actions, the identified issues may need to be reported to the lender if stipulated in their particular requirements

#### Potential risk

There is an identified risk but no further investigation is recommended.

- data indicates the potential for coal mining related issues (GeoRisk + only) or the property is at risk of coastal erosion
- the client should be informed of the recommended actions

Please note, there are niche scenarios within the CON29M element of the GeoRisk + report for which a Potential risk outcome may be presented for which further action may be required.

#### Pass with guidance

There is an identified potential for ground movement but it is unlikely to impact the transaction.

- if a survey has been undertaken at the property that considers ground instability and no issues were found, no further action is required
- however, based on the findings of this report, the purchaser should be encouraged to consider potential instability in any future development or alteration of the ground including planting and removing trees, and regardless of the survey outcome
- if no survey has yet been undertaken, we recommend one is carried out by a suitably qualified and experienced person
- if ground instability issues have been or are subsequently identified in a survey we recommend following any advice given in the survey findings

#### **Pass**

No ground hazards have been identified at the site within the scope and limitations of the report.

## Non-coal mining assessment

This mining search has been compiled from the archive information held by Groundsure. As with all historic mining records, there is no guarantee or assurance of reliability or accuracy of these records. Not all mining activities were recorded or are publically available. Groundsure can't be held responsible for any omissions or errors in the information upon which our interpretation has been based.

Historical mining records vary in document age, reliability, reproduction, quality of the original record, the reason to produce the original document, the skill of the original surveyor and the accuracy of the available surveying equipment at the time of production. It must be accepted that the information is subject to interpretation. Alternative interpretations may be possible.

In any area, sporadic, un-surveyed and ancient mine workings can exist, and unrecorded mine workings or mineralised veins can never be ruled out. Groundsure cannot be held responsible for any settlement or subsidence associated with unrecorded mining features, or from mining plans that are not publically available.

If the property or site is subject to future development, we recommend that the ownership of the minerals below the site's surface, and whether the area is in a Mineral Consultation and/or Safeguarding Area, is established. This information may be sought from a legal adviser, or via the Land Registry and a CON29O respectively. This will help determine whether any mineral safeguarding restrictions apply at the property or site.

In addition, a mining site investigation may be required to satisfy planning or building regulation conditions. Contact Groundsure for









further advice.

### **Coal Authority data**

This report contains Data provided by the Coal Authority. Any and all analysis and interpretation of Coal Authority Data in this report is made by Groundsure Limited and is in no way supported, endorsed or authorised by the Coal Authority. The use of the data is restricted to the terms and provisions contained in this report. Data reproduced in this report may be the copyright of the Coal Authority and permission should be sought from Groundsure Limited prior to any re-use. Due to data collection methods and processing time, there may be a period of up to 2 weeks between the Coal Authority updating their data and it appearing within the Groundsure report.

### National Coastal Erosion Risk Mapping (NCERM)

The National Coastal Erosion Risk Mapping (2018-2021) shows the coastal baseline. This baseline is split to 'frontages'. These are defined as lengths of the coast with consistent characteristics based on the cliff behaviour characteristics and the defence characteristics. It is intended as an up-to-date and reliable benchmark dataset showing erosion extents and rates for three periods:

- Short Term (0 20yr);
- Medium Term (20 50yr); and
- Long Term (50 100yr).

For the 5th, 50th and 95th percentile confidence levels (degrees of certainty, where 95th percentile equates to 95% certainty) for:

- No Active Intervention Policy Scenario; and
- With the implementation of Shoreline Management Plan (SMP) 2 Policies.

Defence type and SMP policies for each of the three periods described above are included.

The data and associated information is intended for guidance - it cannot provide details for individual properties. The NCERM information considers the predominant risk at the coast, although flooding and erosion processes are often linked, and data on the erosion of foreshore features are, in general, not included.

The data describes the upper and lower estimates of erosion risk at a particular location, within which the actual location of the coastline is expected to lie. The data does not estimate the absolute location of the future coastline. Details of geologically complex areas, known as "complex cliffs" are, in general, not included within the estimates of erosion risk due to the inherent uncertainties associated with predicting the timing and extent of erosion at these locations.

This dataset succeeds National Coastal Erosion Risk Mapping (NCERM) - National (2012 - 2017) Attribution statement: © Environment Agency copyright and/or database right

# **BGS Property Shrink Swell Assessment**

This dataset uses OS Open Maps building polygons to derive its assessment. These are often representative of more than one building and so the score assigned is representative of the highest risk found within the connected building units e.g. a pair of semidetached properties or a terraced row. The baseline mapping used to derive the assessment will be updated at least annually.

The assessment does not cover any man-made hazards and is based on, and limited to the input datasets including OS Open Buildings, Office for National Statistics data, Bluesky Tree Map and BGS GeoSure shrink-swell. An indication of natural ground instability related to shrink-swell does not necessarily mean that a location will definitely be affected by ground movement or subsidence. Such an assessment can only be made by inspection of the area by a qualified professional.







## **CON29M** notes and guidance

This report is prepared in accordance with The Law Society Guidance Notes 2018; under which all replies to these enquiries are made. Groundsure's Terms and Conditions are applicable at the time the report was produced.

Property owners have the benefit of statutory protection (under the Coal Mining Subsidence Act 1991). This contains provision for the making good, to the reasonable satisfaction of the owner, of physical damage from disused coal mine workings including disused coal mine entries. A leaflet setting out the rights and obligations of either the Coal Authority or other responsible persons under the 1991 Act can be obtained by telephoning 0345 762 6848. Further information can be found on their website: www.groundstability.com ↗.

The Coal Authority, regardless of responsibility and in conjunction with other public bodies, provide an emergency call out facility in coalfield areas to assess the public safety implications of mining features (including disused mine entries).

The Coal Authority emergency telephone number at all times is 01623 646333.

Responses to The Law Society CON29M (2018) Coal Mining Search enquiries and associated findings and recommendations relating to coal mining risk have been provided by Groundsure Ltd. Groundsure Ltd have additionally provided information relating to the Cheshire Brine Compensation Area, and have compiled all information into this report.

Queries should be made of Groundsure Ltd on 01273 257 755, or via email: info@groundsure.com ↗.

## **CON29M report limitations**

This CON29M (2018) Coal Mining Report has been carried out with reference to all available official Coal Authority licensed data, an extensive collection of abandoned mine plans, maps and records. From this material, we have endeavoured to provide as accurate a report as possible. Any and all analysis and interpretation of licensed Coal Authority data in this report is made by Groundsure

The information provided in this report by Groundsure Ltd has been compiled in response to The Law Society CON29M (2018) Coal Mining search enquiries. The scope of the assessment is limited to interpretation of past, present and future extraction of coal, and does not consider the impact from non-coal mining hazards and/or natural ground stability hazards. The Law Society's Guidance Notes 2018 recommends separate enquiries to the appropriate sources are made with regard to other minerals.

The Report is created by a remote investigation and reviews only information provided by the client (address and site location boundaries) and from the databases of publicly available and/or licensable information that enable a desk-based assessment of the Site. The Report does not include a Site Investigation, nor does Groundsure Ltd make additional specific information requests of the regulatory authorities for any relevant information they may hold.

This report is concerned solely with the Site searched and should not be used in connection with nearby properties, as only known coal mining features that could potentially have a direct influence upon the Site searched are considered relevant; other features present in the general area may have been omitted for ease of reference.

This report is confidential to the client, the client's legal advisor and the client's Mortgage lender, as defined in the Groundsure terms & conditions, and as such may be used by them for conveyancing or related purposes. Groundsure has no liability toward any person or organisation not party to commissioning this report. This report or any part of it is not permitted to be reproduced, copied, altered or in any other way distributed by any other person or organisation.

Additional mine entry assessment is based on and limited to the data supplied by the Coal Authority at the time of production. In order to determine whether a property is within the likely zone of influence of a disused coal mine entry the following is considered: the actual or plotted position of the mine entry, its known or assumed diameter and the thickness of superficial deposits above rockhead. Where these figures are not known, assumptions based on established estimations have been made.







# **CON29M report licensing**

This report contains Data provided by the Coal Authority. Any and all analysis and interpretation of Coal Authority Data in this report is made by Groundsure Limited and is in no way supported, endorsed or authorised by the Coal Authority. The use of the data is restricted to the terms and provisions contained in this report. Data reproduced in this report may be the copyright of the Coal Authority and permission should be sought from Groundsure Limited prior to any re-use. Due to data collection methods and processing time, there may be a period of up to 2 weeks between the Coal Authority updating their data and it appearing within the Groundsure report.

The Law Society CON29M Coal Mining search enquiries are protected by copyright owned by The Law Society of 113 Chancery Lane, London WC2A 1PL.

© Crown Copyright (2024) Ordnance Survey Licence Number 0100035207. May contain British Geological Survey materials © NERC (2024).

This report may contain public sector information licensed under the Open Government Licence v3.0.

This report may contain plans and records held by the Coal Authority and made publicly available at the time of inspection which may include British Geological Survey and Ordnance Survey data.



# **Conveyancing Information Executive and our terms & conditions**

#### IMPORTANT CONSUMER PROTECTION INFORMATION

This search has been produced by Groundsure Ltd, Nile House, Nile Street, Brighton, BN1 1HW. Tel: 01273 257 755. Email: <a href="mailto:info@groundsure.com">info@groundsure.com</a> ✓. Groundsure adheres to the Conveyancing Information Executive Standards.

#### The Standards

- Conveyancing Information Executive Members shall act in a professional and honest manner at all times in line with the Conveyancing Information Executive Standards and carry out the delivery of the Search with integrity and due care and skill.
- Compliance with the Conveyancing Information Executive Standards will be a condition within the Conveyancing Information Executive Member's Terms and Conditions.
- Conveyancing Information Executive Members will promote the benefits of and deliver the Search to the agreed standards and in the best interests of the customer and associated parties.

#### **Complaints Advice**

If you have a query or complaint about your search, you should raise it directly with the search firm, and if appropriate ask for any complaint to be considered under their formal internal complaints procedure.

If you remain dissatisfied with the firm's final response, after your complaint has been formally considered, or if the firm has exceeded the response timescales, you may refer your complaint for consideration under The Property Ombudsman scheme (TPOs). The Ombudsman can award up to £5,000 to you if the Ombudsman finds that you have suffered actual financial loss and/or aggravation, distress or inconvenience as a result of your search provider failing to keep to the Standards.

Please note that all queries or complaints regarding your search should be directed to your search provider in the first instance, not to TPOs.

#### COMPLAINTS PROCEDURE: If you want to make a complaint, we will:

- acknowledge it within 5 working days of receipt
- normally deal with it fully and provide a final response, in writing, within 20 working days of receipt
- liaise, at your request, with anyone acting formally on your behalf

#### Complaints should be sent to:

Operations Director, Groundsure Ltd, Nile House, Nile Street, Brighton, BN1 1HW. Tel: 01273 257 755. Email: <a href="mailto:info@groundsure.com">info@groundsure.com</a> If you are not satisfied with our final response, or if we exceed the response timescales, you may refer the complaint to The Property Ombudsman scheme (TPOs): Tel: 01722 333306, E-mail: <a href="mailto:admin@tpos.co.uk">admin@tpos.co.uk</a> We will co-operate fully with the Ombudsman during an investigation and comply with their final decision.

Groundsure's Terms and Conditions can be viewed online at this link: <a href="www.groundsure.com/terms-and-conditions-april-2023/">www.groundsure.com/terms-and-conditions-april-2023/</a>

## Important consumer protection information

All of the advice and reports that Groundsure produces are covered by a comprehensive Remediation Contribution policy to ensure customers are protected, see <a href="https://www.groundsure.com/remediation">www.groundsure.com/remediation</a> or full details.

# **Data providers**

Groundsure works with respected data providers to bring you the most relevant and accurate information in your Georisk + Residential report. To find out who they are and their areas of expertise see <a href="https://www.groundsure.com/sources-reference">www.groundsure.com/sources-reference</a>.



Ref: Sample\_Georisk+Res Your ref: Sample Grid ref: 123456 123456

(24)



# **Coal Mining Report Insurance Policy**



### **Coal Mining Report Insurance Policy**

#### The Schedule

Policy Number: The Reference contained in the Coal Mining Search Report

Premium: £1.40 inclusive of Insurance Premium Tax at 12%

Property: The property which is the subject of the Coal Mining Search Report

Limit of Indemnity: £100,000 increasing by 10% compound per annum on each anniversary of and for the first 10 years following the

**Commencement Date** 

Commencement Date: The date of the Coal Mining Search Report

#### You/Your:

1. A purchaser of the **Property** 

2. A lender providing a Mortgage in connection with a purchase of the Property

3. A lender providing a Mortgage by way of a re-mortgage of the Property

#### **Definitions**

Where a word is defined below or in the schedule it shall carry the same meaning wherever it appears in bold text in this policy

Insured Use: The continued use of the Property as a single house or flat or a single commercial premises

Market Value: The value as determined by a surveyor appointed by agreement between You and Us or (in default of agreement) the President for the time being of the Royal Institution of Chartered Surveyors

Mortgage: A mortgage or charge secured on the Property by an institutional mortgage lender

Coal Mining Search Report: The coal mining search report attached to this policy

**Search:** An official search comprising a search in form CON29M (2018) being mining searches relating to coal and brine in the area in which the **Property** is situated

#### We/Our/Us:

Zurich Insurance plc. A public limited company incorporated in Ireland. Registration No. 13460. Registered Office: Zurich House, Ballsbridge Park, Dublin 4, Ireland. UK Branch registered in England and Wales Registration No. BR7985. UK Branch Head Office: The Zurich Centre, 3000 Parkway, Whiteley, Fareham, Hampshire PO15 7JZ.

Zurich Insurance plc is authorised by the Central Bank of Ireland and authorised and subject to limited regulation by the Financial Conduct Authority. Details about the extent of our authorisation by the Financial Conduct Authority are available from us on request. Our FCA Firm Reference Number is 203093.

Communications may be monitored or recorded to improve our service and for security and regulatory purposes.

© Copyright – Zurich Insurance plc 2018. All rights reserved. Reproduction, adaptation, or translation without prior written permission is prohibited except as allowed under copyright laws.



Ref: Sample\_Georisk+Res Your ref: Sample Grid ref: 123456 123456

(2





#### **Your Policy**

This is a legal document and should be kept in a safe place.

This policy is an agreement between **You** and **Us** and cover is provided subject to the payment of the **Premium**.

You must read this policy and its conditions, exclusions, schedule and any endorsements as one contract. Please read all of them to make sure that they provide the cover You require. If they do not, please contact Us or Your insurance adviser who arranged the policy for You.

When **You** take out and make changes to the cover provided by this policy, **You** must take reasonable care to ensure that **You** accurately answer any questions which **We** ask of **You** and that any information **You** give **Us** is accurate. If **You** are taking out this policy for purposes which are mainly related to **Your** trade, business or profession, **You** must also let **Us** know about all facts which are material to **Our** decision to provide **You** with insurance. Failure to meet these obligations could result in this policy being invalidated, a claim not being paid, or an additional premium being charged.

#### Fair presentation of the risk

- a) At inception of this policy and also whenever changes are made to it at Your request You must:
  - i) where **You** have taken out this policy for purposes which are wholly or mainly related to **Your** trade, business or profession, disclose to **Us** all material facts in a clear and accessible manner and not misrepresent any material facts, and
  - ii) where **You** have taken out this policy for purposes which are wholly or mainly unrelated to **Your** trade, business or profession, take reasonable care not to misrepresent any material facts.
- b) If **You** do not comply with clause a) of this condition **We** may:
  - i) avoid this policy which means that **We** will treat it as if it had never existed and refuse all claims where any non-disclosure or misrepresentation by **You** is proven by **Us** to be deliberate or reckless in which case **We** will not return the premium paid by **You**; and
  - ii) recover from You any amount We have already paid for any claims including costs or expenses We have incurred.
- c) If You do not comply with clause a) of this condition and the non-disclosure or misrepresentation is not deliberate or reckless this policy may be affected in one or more of the following ways depending on what **We** would have done if **We** had known about the facts which **You** failed to disclose or misrepresented:
  - i) if **We** would not have provided **You** with any cover **We** will have the option to:
  - 1. avoid the policy which means that **We** will treat it as if it had never existed and repay the premium paid; and
  - 2. recover from You any amount We have already paid for any claims including costs or expenses We have incurred
  - ii) if **We** would have applied different terms to the cover **We** will have the option to treat this policy as if those different terms apply. **We** may recover any payments made by **Us** on claims which have already been paid to the extent that such claims would not have been payable had such additional terms been applied
  - iii) if **We** would have charged **You** a higher premium for providing the cover **We** will charge **You** the additional premium which **You** must pay in full.
- d) If any insured person, other than **You**, is responsible for a misrepresentation or failure to make a fair presentation of the risk, **We** will invoke the remedies available to **Us** under this condition as against that particular person as if a separate insurance contract had been issued to them leaving the remainder of the policy unaffected.

NB: For the purposes of the duty of disclosure stated in paragraphs a) i) and ii) above the content of the **Coal Mining Search Report** will be deemed to satisfy **Your** disclosure obligations.

#### Cover

- 1. You are in the process of purchasing the Property relying on the Coal Mining Search Report and/or
- 2. You (being a lender) have agreed to provide a Mortgage in connection with Your borrower's purchase or re-mortgage of the Property relying on the Coal Mining Search Report.

We will pay the following losses sustained by You arising out of the Property being affected by any matter which would have been revealed by a Search had one been carried out on the date of the Coal Mining Search Report but which was not revealed by the Coal Mining Search Report:





Sample Site, Sample Street, Anytown, UK

# GeoRisk +

- 1. any reduction in Market Value of the Property calculated at the date You become aware of the matter(s) and/or loss in connection with a Mortgage as a result of such reduction.
- 2. all other costs and expenses including out of court settlement costs incurred by Us or by You with Our prior written agreement.

#### Waiver of Breach of Policy Condition

We will not exercise Our right to avoid Our liability to You in respect of loss where You have inadvertently breached any term or condition of the policy provided that such breach does not prejudice Our rights and remedies under the policy or otherwise directly or indirectly result in or increase the amount of any loss.

#### **Protection for Mortgagees and Successors in Title**

We will not avoid Our liability to make a payment to You solely because another person breaches the terms and conditions of this policy, provided such breach was not committed on Your behalf or with Your agreement, and We will invoke the remedies available to Us under the Policy as against that other person as if a separate insurance contract had been issued to them leaving the remainder of the policy unaffected.

#### Joint Insured

Any party insured under this policy standing in the relation of parent company, subsidiary company, associated company, branch office or joint venture partner to each other will be deemed to be joint insured for the purposes of this policy and jointly liable and responsible for any breach of any terms and conditions of this policy. If there is any inconsistency between this clause and any other term of this policy, this clause shall prevail.

#### **Exclusions**

We will not pay for any:

- 1. amount in excess of the Limit of Indemnity.
- 2. loss which would be recoverable under a household buildings insurance policy.
- 3. loss arising from any matter that **You** were aware of at the **Commencement Date**.
- 4. loss if the **Property** is used for any purpose other than the **Insured Use**.

#### Claims Conditions and How to Claim

#### 1. You must:

- i) give Us written notice as soon as possible of any potential or actual claim or any circumstances likely to result in a claim. Please provide the policy number, Your name, the full address of the Property and a brief description of the incident that has occurred. Notifications should be sent to: Speciality Lines Claims Team, Zurich Insurance, 8th Floor, 70 Mark Lane, London, EC3R 7NQ. Email: <a href="mailto:claims@uk.zurich.com">claims@uk.zurich.com</a> <a href="mailto:claims
- ii) pass all court documents and/or other communications to Us as soon as possible after receipt
- iii) not deal with, make any admission of liability or attempt to settle a claim without Our prior written agreement.
- iv) agree to and carry out at **Our** expense all things necessary to minimise any loss.
- v) provide all information and assistance that **We** may require to help defend and settle the claim.

#### 2. We are entitled to:

- i) decide how to settle or defend a claim and may carry out proceedings in the name of any person insured under this policy, including proceedings for recovering any claim.
- ii) pay to You at any time, an amount equal to the Limit of Indemnity or any lower amount for which the claim can be settled, after deduction of any sum already paid. We may then give up control of and have no further liability in connection with the
- 3. If We admit liability for a claim but there is a dispute as to the amount to be paid the dispute will be referred to an arbitrator. The arbitrator will be appointed jointly by You and Us in accordance with the law at the time. You may not take any legal action against **Us** over the dispute before the arbitrator has reached a decision.
- 4. If You or anyone acting on Your behalf:







#### Sample Site, Sample Street, Anytown, UK

# GeoRisk +

- a) makes a fraudulent or exaggerated claim under this policy; or
- b) uses fraudulent means or devices including the submission of false or forged documents in support of a claim whether or not the claim is itself genuine; or
- c) makes a false statement in support of a claim whether or not the claim is itself genuine; or
- d) submits a claim under this policy for loss or damage which **You** or anyone acting on **Your** behalf or in connivance with **You** deliberately caused; or
- e) realises after submitting what You reasonably believed was a genuine claim under this policy and then fails to tell Us that You have not suffered any loss or damage; or
- f) suppresses information which You know would otherwise enable Us to refuse to pay a claim under this policy

We will be entitled to refuse to pay the whole of the claim and recover any sums that We have already paid in respect of the claim.

If any fraud is perpetrated by or on behalf of an insured person and not on behalf of You this condition should be read as if it applies only to that insured person's claim and references to this policy should be read as if they were references to the cover effected for that person alone and not to the policy as a whole.

- 5. If any claim is covered by any other insurance, **We** will not pay for more than **Our** share of that claim.
- 6. The most We will pay for any loss (or all losses in the aggregate), including costs and expenses agreed by Us is the Limit of Indemnity. Once We have paid a loss or losses equal to the amount of the Limit of Indemnity, We will have no further liability under this policy.

#### **General Conditions**

- 1. Neither You (nor anyone acting on Your behalf) must disclose the existence of this policy to any other party except Your legal and other professional advisers, prospective purchasers, lessees and tenants of the Property, their respective mortgagees, legal and other professional advisers.
- 2. In the UK the law allows both **You** and **Us** to choose the law applicable to the contract. This contract will be subject to the relevant law of England and Wales, Scotland, Northern Ireland, the Isle of Man or the Channel Islands depending upon the Property address stated in the Schedule. If there is any dispute as to which law applies it will be English law. The parties agree to submit to the exclusive jurisdiction of the English courts.
- 3. Notwithstanding any other terms of this policy **We** will be deemed not to provide cover nor will **We** make any payment or provide any service or benefit to You or any other party to the extent that such cover, payment, service, benefit and/or any business or activity of Yours would violate any applicable trade or economic sanctions law or regulation.

#### **Cancellation Clause**

If You have taken out this policy for purposes which are wholly or mainly unrelated to Your trade, business or profession, You may cancel this policy within 14 days of receiving the policy by writing to Us and in such event We may, at Our discretion, charge You for the time that You have been on cover. Any refund will be made to the party who paid the premium. If You do cancel, You may be in breach of the terms of Your mortgage or the terms of the contract for the sale of Your property. If You are in doubt, You may wish to seek legal advice prior to cancellation.

### **Fair Processing and Complaints Procedure Our Complaints Procedure**

#### Our commitment to customer service

We are committed to providing a high level of customer service. If you feel we have not delivered this, we would welcome the opportunity to put things right for you.

#### Who to contact in the first instance

Many concerns can be resolved straight away. Therefore in the first instance, please get in touch with your usual contact at Zurich or your broker or insurance intermediary, as they will generally be able to provide you with a prompt response to your satisfaction.

Contact details will be provided on correspondence that we or our representatives have sent you.

#### Many complaints can be resolved within a few days of receipt

If we can resolve your complaint to your satisfaction within the first few days of receipt, we will do so. Otherwise, we will keep you







Sample Site, Sample Street, Anytown, UK



updated with progress and will provide you with our decision as quickly as possible.

#### Next steps if you are still unhappy

If you are not happy with the outcome of your complaint, you may be able to ask the Financial Ombudsman Service to review your case.

We will let you know if we believe the ombudsman service can consider your complaint when we provide you with our decision. The service they provide is free and impartial, but you would need to contact them within 6 months of the date of our decision.

More information about the ombudsman and the type of complaints they can review is available via their website  $\underline{\text{www.financial-ombudsman.org.uk}}$   $\nearrow$ .

You can also contact them as follows:

**Post**: Financial Ombudsman Service, Exchange Tower, London, E14 9SR **Telephone**: 08000 234567 (free on mobile phones and landlines)

Email: complaint.info@financial-ombudsman.org.uk ↗

If the Financial Ombudsman Service is unable to consider your complaint, you may wish to obtain advice from the Citizens Advice Bureau or seek legal advice.

#### The Financial Services Compensation Scheme (FSCS)

We are covered by the Financial Services Compensation Scheme (FSCS) which means that you may be entitled to compensation if we are unable to meet our obligations to you. Further information is available on <a href="https://www.fscs.org.uk">www.fscs.org.uk</a>  $\nearrow$  or by contacting the FSCS directly on 0800 678 1100.

#### How we use your information

#### Who controls your personal information

This notice tells you how Zurich Insurance plc ('Zurich'), as data controller, will deal with your personal information. Where Zurich introduces you to a company outside the group, that company will tell you how your personal information will be used.

You can ask for further information about our use of your personal information or complain about its use in the first instance, by contacting our Data Protection Officer at: Zurich Insurance Group, Tri-centre 1, Newbridge Square, Swindon, SN1 1HN or by emailing the Data Protection Officer at <a href="mailto:GBZ.General.Data.Protection@uk.zurich.com">GBZ.General.Data.Protection@uk.zurich.com</a>.

If you have any concerns regarding our processing of your personal information, or are not satisfied with our handling of any request by you in relation to your rights, you also have the right to make a complaint to the Information Commissioner's Office. Their address is: First Contact Team, Information Commissioner's Office, Wycliffe House, Water Lane, Wilmslow, SK9 5AF.

#### What personal information we collect about you

We will collect and process the personal information that you give us by phone, e-mail, filling in forms, including on our website, and when you report a problem with our website. We also collect personal information from your appointed agent such as your trustee, broker, intermediary or financial adviser in order to provide you with the services you have requested and from other sources, such as credit reference agencies and other insurance companies, for verification purposes. We will also collect information you have volunteered to be in the public domain and other industry-wide sources. We will only collect personal information that we require to fulfil our contractual or legal requirements unless you consent to provide additional information. The type of personal information we will collect includes; basic personal information (i.e. name, address and date of birth), occupation and financial details, health and family information, claims and convictions information and where you have requested other individuals be included in the arrangement, personal information about those individuals.

If you give us personal information on other individuals, this will be used to provide you with a quotation and/or contract of insurance and/or provision of financial services. You agree you have their permission to do so. Except where you are managing the contract on another's behalf, please ensure that the individual knows how their personal information will be used by Zurich. More information about this can be found in the 'How we use your personal information' section.

#### How we use your personal information

We and our selected third parties will only collect and use your personal information (i) where the processing is necessary in connection with providing you with a quotation and/or contract of insurance and/or provision of financial services that you have requested; (ii) to meet our legal or regulatory obligations; or (iii) for our 'legitimate interests'. It is in our legitimate interests to collect





Sample Site, Sample Street, Anytown, UK

# GeoRisk +

your personal information as it provides us with the information that we need to provide our services to you more effectively including providing you with information about our products and services. We will always ensure that we keep the amount of information collected and the extent of any processing to the absolute minimum to meet this legitimate interest. Examples of the purposes for which we will collect and use your personal information are:

- 1. to provide you with a quotation and/or contract of insurance;
- 2. to identify you when you contact us;
- 3. to deal with administration and assess claims;
- 4. to make and receive payments;
- 5. to obtain feedback on the service we provide to you;
- 6. to administer our site and for internal operations including troubleshooting, data analysis, testing, research, statistical and survey purposes;
- 7. for fraud prevention and detection purposes.

We will contact you to obtain consent prior to processing your personal information for any other purpose, including for the purposes of targeted marketing unless we already have consent to do so.

#### Who we share your personal information with

Where necessary, we will share the personal information you gave us for the purposes of providing you with the goods and services you requested with the types of organisations described below:

associated companies including reinsurers, suppliers and service providers; introducers and professional advisers; regulatory and legal bodies; survey and research organisations; credit reference agencies; healthcare professionals, social and welfare organisations; and other insurance companies

Or, in order to meet our legal or regulatory requirements, with the types of organisations described below:

regulatory and legal bodies; central government or local councils; law enforcement bodies, including investigators; credit reference agencies; and other insurance companies

#### How we use your personal information for websites and email communications

When you visit one of our websites we may collect information from you such as your email address or IP address. This helps us to track unique visits and monitor patterns of customer website traffic, such as who visits and why they visit.

We use cookies and/or pixel tags on some pages of our website. A cookie is a small text file sent to your computer. A pixel tag is an invisible tag placed on certain pages of our website but not on your computer. Pixel tags usually work together with cookies to assist us to provide you with a more tailored service. This allows us to monitor and improve our email communications and website. Useful information about cookies, including how to remove them, can be found on our websites.

#### How we transfer your personal information to other countries

Where we transfer your personal information to countries that are outside of the UK and the European Union (EU) we will ensure that it is protected and that the transfer is lawful. We will do this by ensuring that the personal information is given adequate safeguards by using 'standard contractual clauses' which have been adopted or approved by the UK and the EU, or other solutions that are in line with the requirements of European data protection laws.

A copy of our security measures for personal information transfers can be obtained from our Data Protection Officer at: Zurich Insurance Group, Tri-centre 1, Newbridge Square, Swindon, SN1 1HN, or by emailing the Data Protection Officer at GBZ.General.Data.Protection@uk.zurich.com ↗.

#### How long we keep your personal information for

We will retain and process your personal information for as long as necessary to meet the purposes for which it was originally

Contact us with any questions at:





#### Sample Site, Sample Street, Anytown, UK

# GeoRisk +

collected. These periods of time are subject to legal, tax and regulatory requirements or to enable us to manage our business.

#### Your data protection rights

You have a number of rights under the data protection laws, namely:

to access your data (by way of a subject access request);

to have your data rectified if it is inaccurate or incomplete;

in certain circumstances, to have your data deleted or removed;

in certain circumstances, to restrict the processing of your data;

a right of data portability, namely to obtain and reuse your data for your own purposes across different services;

to object to direct marketing;

not to be subject to automated decision making (including profiling), where it produces a legal effect or a similarly significant effect on you;

to claim compensation for damages caused by a breach of the data protection legislation.

if we are processing your personal information with your consent, you have the right to withdraw your consent at any time.

We will, for the purposes of providing you with a contract of insurance, processing claims, reinsurance and targeted marketing, process your personal information by means of automated decision making and profiling where we have a legitimate interest or you have consented to this.

#### What happens if you fail to provide your personal information to us

If you do not provide us with your personal information, we will not be able to provide you with a contract or assess future claims for the service you have requested.

#### Fraud prevention and detection

In order to prevent and detect fraud we may at any time:

check your personal data against counter fraud systems

use your information to search against various publicly available and third party resources

use industry fraud tools including undertaking credit searches and to review your claims history

share information about you with other organisations including but not limited to the police, the Insurance Fraud Bureau (IFB), other insurers and other interested parties.

If you provide false or inaccurate information and fraud is identified, the matter will be investigated and appropriate action taken. This may result in your case being referred to the Insurance Fraud Enforcement Department (IFED) or other police forces and fraud prevention agencies. You may face fines or criminal prosecution. In addition, Zurich may register your name on the Insurance Fraud Register, an industry-wide fraud database.

#### Claims history

We may pass information relating to claims or potential claims to any relevant database. We and other insurers may search these databases when you apply for insurance, when claims or potential claims are notified to us or at time of renewal to validate your claims history or that of any other person or property likely to be involved in the policy or claim.

This helps to check information provided and prevent fraudulent claims.



Ref: Sample\_Georisk+Res Your ref: Sample

Grid ref: 123456 123456